

DEPARTMENT OF PUBLIC WORKS 750 SOUTH FIFTH STREET NASHVILLE, TENNESSEE 37206

Memorandum

To:

Bob Leeman, Planning Department

From:

Bonnie Crumby, Public Works

Date:

June 4, 2015

REF:

7th Ave S & Alley #114 proposed r/w and easement abandonment

Map 93-10 / District 16

Enclosed is a Mandatory Referral Application for the proposed abandonment of 7th Ave N & Alley #114 right-of-way and easement requested by Mike L. Large as shown on the attached portion of Property Map 93-10 & survey sketches.

Portion proposed to be abandoned:

7th Ave S right-of-way in front of parcel 178 on Map 93-10. Alley #114 from Lafayette St approximately 94' northward.

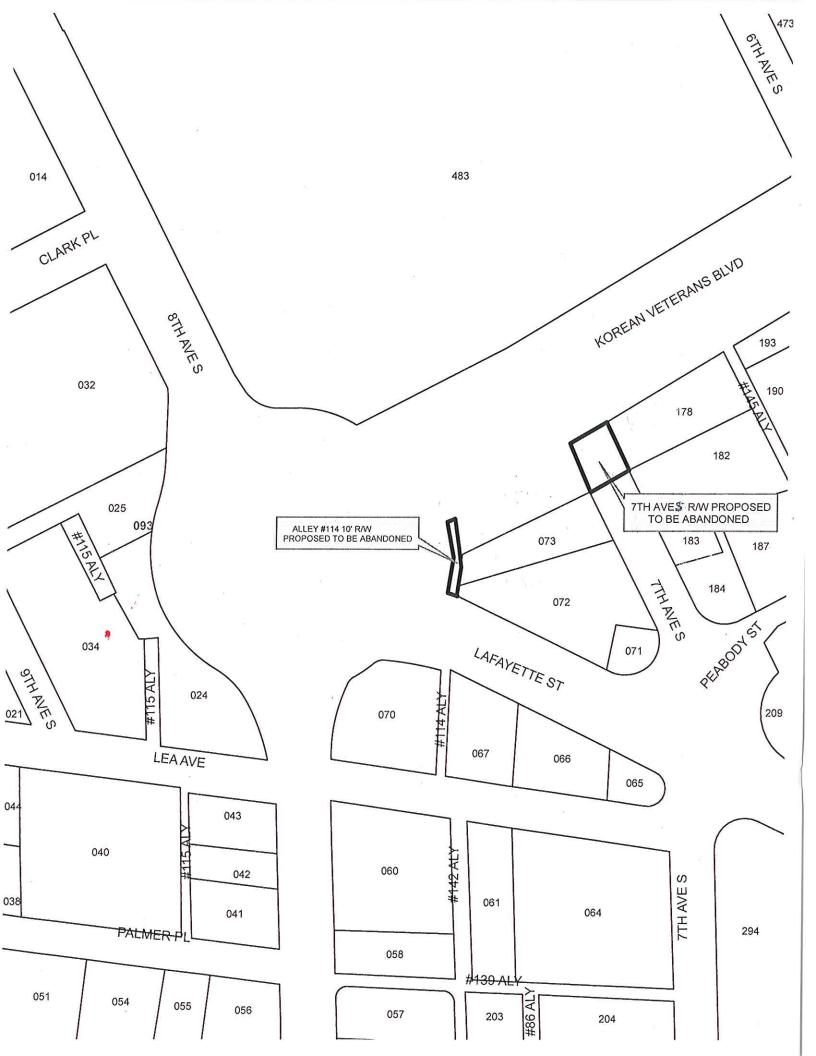
Please process this application. Let me know if you have any questions regarding the proposed right-of-way and easement abandonment.

Metropolitan Government Department of Public Works 750 South 5th Street ◆ Nashville, TN 37206 ◆ (615) 862-8750 ◆ www.nashville.gov/pw

Mandatory Referral Application: Street / Alley Closure

*** Before filing this application, please review checklist on the back of this application. ***

(MPW staff assigns project #)	0	Date Submitted: 5 2773
Closure Type: ☑ Street ☑ Alley	Easements: ☐ Retain utilities ☑ Abandon utilities & relocate	e at applicant's expense
Street/Alley Location: 7th Avenue South & All Street Name(s) / Alley Number(s) Lafayette Street and F Street / Alley Located Between?		
abandoned with the KVB	construction. We would	
Applicant: All correspondence will be mailed ☐ Architect ☐ Engineer ☐ Property	Type: Easements: et	
Name: Michael L. Large Business: Mainland Acquisitions, Address: 118 16th Ave S, Ste 23	LLC Street / Alley C	osure \$300.00
Fax:	Accepted by: -1565 mobile	\$ 300
E-mail: mlarge@mainlandcompanie. Applicant's Signature:	. COM	



ALLEY # 114 - A

THUESSEE NO. KOREAN VETERANS BOULEVARD 5.10 5.05 N 58039124" E 32.53 PART OF 10' ALLEY 459 SQ. FT. 0.01 ACRES 43.59 2448.6 SQ. FT. 0.06 ACRES Delta: 37°18'1" Radius: 145' (72) Length: 94.40' S. Chord Bearing: 5 1°8'49" E Chord: 92.74' No4020,27,5:05

Delta: 52°14'3" Radius: 27.42'

Chord: 43.48'

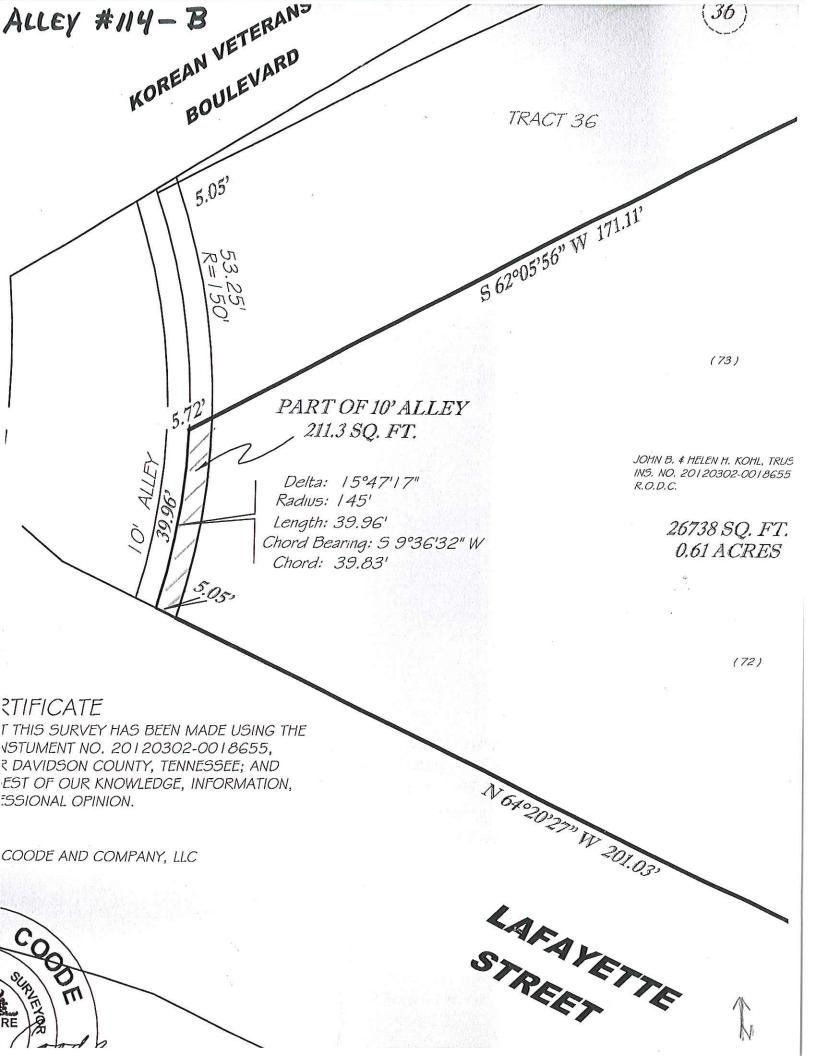
Delta: 14°7'31" Radius: 176.79' Length: 43.59'

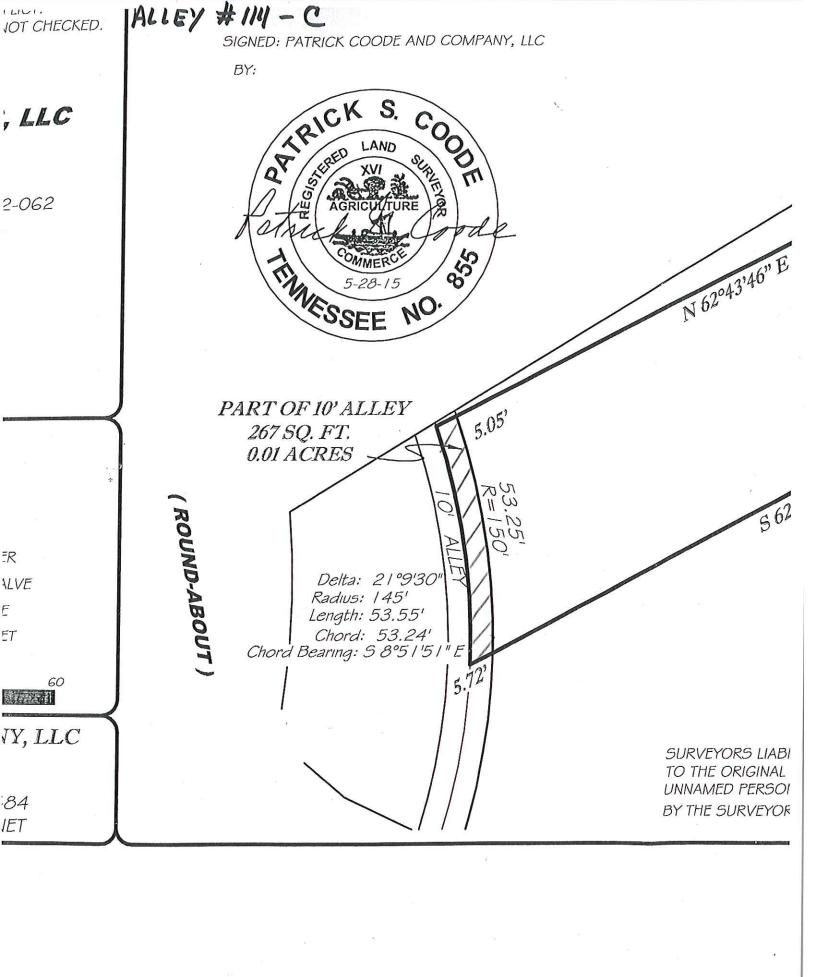
Length: 25'

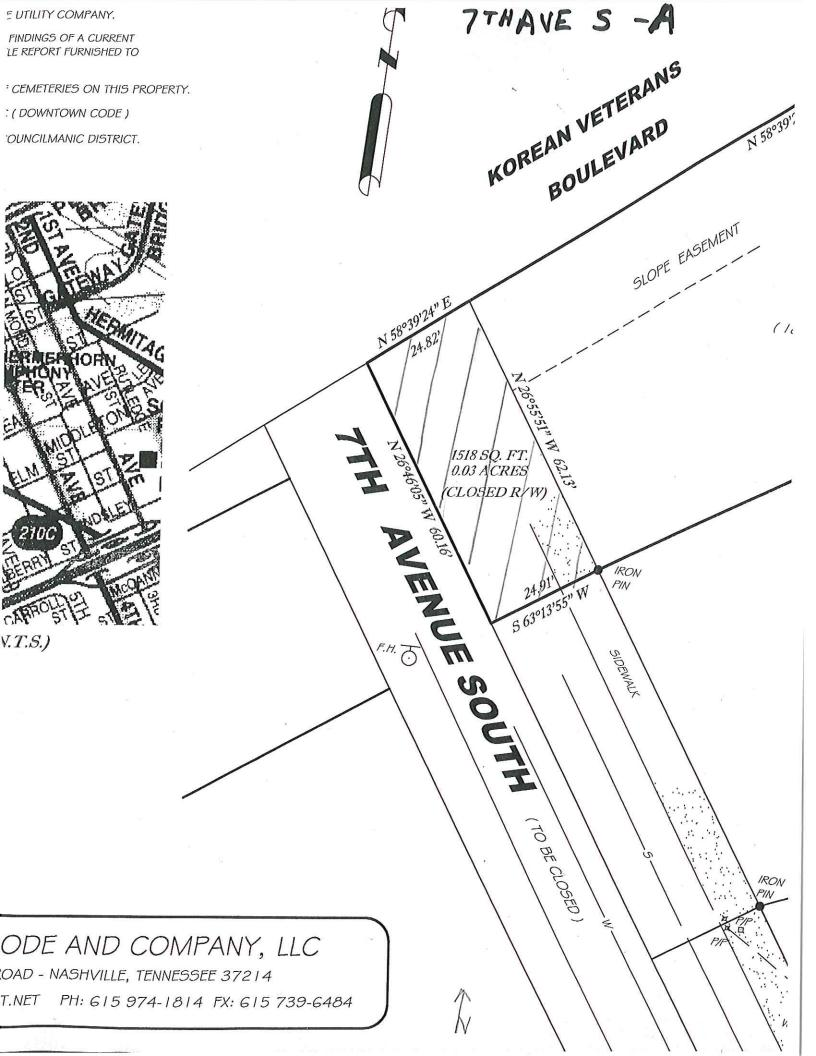
Chord Bearing: N 35°55'56" W

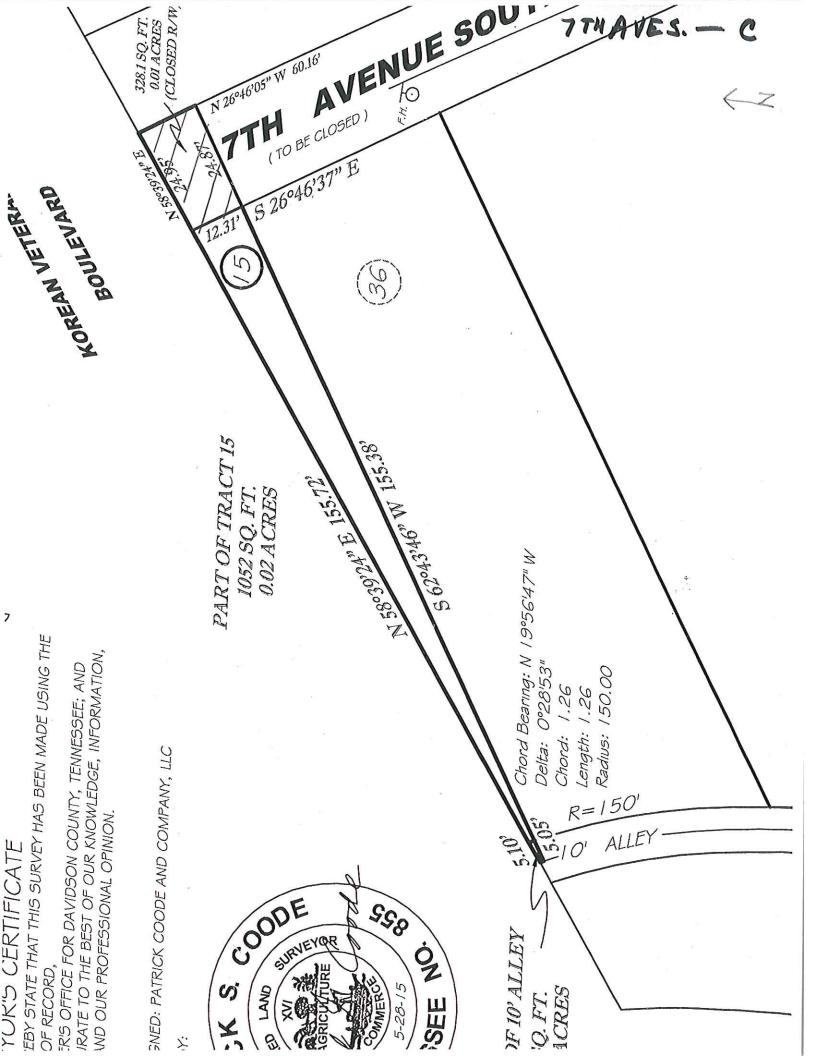
Chord Bearing: 5 1°41'5" W

Chord: 24.14'









SIGNATURE(S)

(copy this sheet if needed for additional signatures)

As the owner(s) of property, I/we agree to the submission of this mandatory referral application to the Metropolitan Government Department of Public Works for a street and/or alley closure. We live adjacent to this street/alley and/or we consider ourselves an affected property owner.

Printed Name & Signature (required)	Address	Phone #	Мар	Parcel
John B. Kohl & Helen H., Trustees July Wohl	6408 Harding Road Nashville, TN 37205		93-10	72,73478
John B Kohl Living Trust B Koll, TTE She Wohl	6408 Harding Road Nashville, TN 37205		93-10	1836/84
State of Tennessee (see note 1)	SEE 2ND SIGNATURE PAGE		Excess KVB right of wa northwest of W of ALLE	nd of 7th
the title to the the property as	roperty was taken as peroperty. Frank Ghother the previous property to purchase the property title.	rtner is in the owner, and Ma	e process o inland Acqu	f purchasi isitions, [
11/1	Mainland Acquisitions 118 16th Ave S., Ste Nashville, TN 37203	1		
	,			
				,

SIGNATURE(S)
(copy this sheet if needed for additional signatures)

As the owner(s) of property, I/we agree to the submission of this mandatory referral application to the Metropolitan Government Department of Public Works for a street and/or alley closure. We live adjacent to this street/alley and/or we consider ourselves an affected property owner.

Printed Name & Signature (required)	Address	Phone #	Мар	Parcel
John B. Kohl &	6408 Harding Road		100 100	V 12 - 101/
Helen H., Trustees			93-100	72,734787
ALL BKORD THE				178?
The Arche			.10	
7-1 D 7-1-1 X 1-1-	(400 !! !!			
John B Kohl Living	Nashville, TN 37205		93-100	83684
Sherveche	Madiiville, IN 37203			
We VAP 10				
value to cont			1	
	A Fig. sy			
,			15	
		Security Control of the Control of t		
State of Tennessee	***********		Excess KVB	
(see pote 1)			right of wa	
JEFF			west of Alley # 11	4
MAM HOGE				
Mote 1. This pr	operty was taken as	part of the KVE	project.	Metro owns
the title to the	property. Frank Gh	ertner is in th	e process of	purchasin
	the previous property			
	o purchase the proper	rty from Mr. Gh	ertner, once	he he
re-acquires the				
	Mainland Acquisitions	(
	18 16th Ave S., Ste ashville, TN 37203	230		
\wedge	ashville, TN 3/203	615-457-3005		250
		013-437-3003		
	8		1	
	>			
	=			
T				
-			-	
		(1.1)		



METROPOLITAN GOVERNMENT OF NASHVILLE AND DAVIDSON COUNTY

Planning Department Metro Office Building 800 Second Avenue South Nashville, Tennessee 37201

AMENDED

June 16, 2015

To: Bonnie Crumby, Metro Public Works Department

Re: 7th Ave S & Alley #114 Abandonment

Planning Commission Mandatory Referral #2015M-015AB-001

Council District #19 - Erica Gilmore, Council Member

On behalf of the Metropolitan Planning Commission, the following item, referred to the Commission as required by the Metro Charter, has been recommended for *approval* to the Metropolitan Council:

A request to abandon a portion of right-of-way of Alley #114 from Lafayette Street northward and a portion of right-of-way on 7th Ave S (easements and utilities to be abandoned) on properties located at Lafayette Street (unnumbered) and 400, 417, 422, and 424 7th Avenue S, requested by Mainland Acquisitions, LLC, applicant; John and Helen Kohl, owners.

The relevant Metro agencies (Metro Parks, Metro Public Works, Metro Water Services, Metro Emergency Communications, the Nashville Electric Service, Metro Finance – Public Property and the Metro Historical Commission) have reviewed the proposal and concur in the recommendation for approval. This request must be approved by the Metro Council to become effective. There is a sketch showing the location of this request attached to this letter.

Comments that apply to this approval: None

This recommendation for approval is given as set forth in the Metropolitan Planning Commission Rules and Procedures. If you have any questions about this matter, please contact Peggy Deaner at peggy.deaner@nashville.gov or 862-7148.

Sincerely

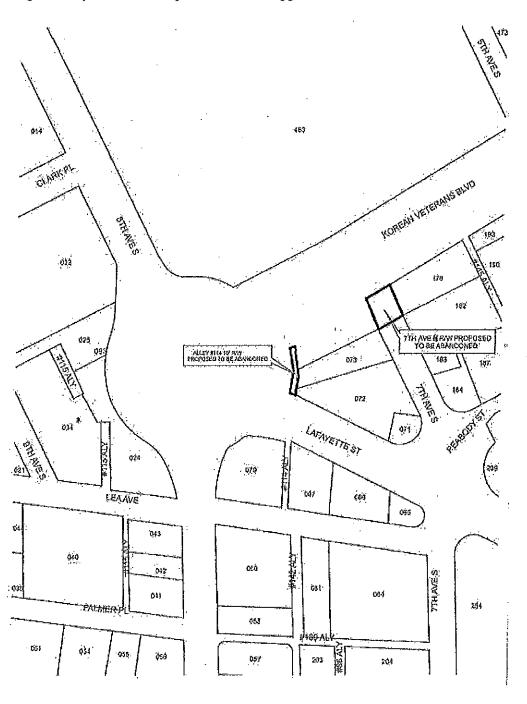
Doug Sloan Deputy Director

Metro Planning Department

cc: Metro Clerk, Shannon Hall

Re: 7th Ave S & Alley #114 Abandonment
Planning Commission Mandatory Referral #2015M-015AB-001
Council District #19 – Erica Gilmore, Council Member

A request to abandon a portion of right-of-way of Alley #114 from Lafayette Street northward and a portion of right-of-way on 7th Ave S (easements and utilities to be abandoned) on properties located at Lafayette Street (unnumbered) and 400, 417, 422, and 424 7th Avenue S, requested by Mainland Acquisitions, LLC, applicant; John and Helen Kohl, owners.



ALLEY # 114 - A

FINESSEE NO. Korean veterans BOULEVARD N 58°39'24" E PART OF 10' ALLEY 459 SQ, FT, 0.01 ACRES ALLEY 2448.6 SQ. FT. Delta: 37°18'1" 0.06 ACRES Radius: 145' (72) Lengthi 94,40' Chard Bearings 3 1°8'49' E Chards 92,74' LAFAVETT

Deltar: 14°7'31° Radius:*176.79' Length: 43,59' Chord Bearing: \$ 1°41'5" W Chord: 43.48'

Delta: 52°14'3" Radius: 27,42' Longth: 25' Chord Bearing: N 35°55'56" W

Chord: 24, 14'

٧

